U.S. PUBLIC LAND SURVEY MONUMENT RECORD

NOTE: THIS FORM IS INTENDED AND DESIGNED TO FULFILL ALL REQUIREMENTS OF WISCONSIN ADMINISTRATIVE CODE CHAPTER A-E 7.08 U.S. PUBLIC LAND SURVEY MONUMENT RECORD (3) (a)(b)(c)(d)(e)(f)(g)(h)(l). AN ADDITIONAL SHEET MAY BE ADDED IF NECESSARY TO CONFIRM WITH SAID REQUIREMENTS.

(a) CORNER LOCATION:

SOUTHEAST CORNER OF SECTION 10

TOWNSHIP 34 NORTH

RANGE 4 EAST

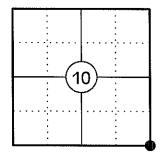
TOWN OF TOMAHAWK

COUNTY OF LINCOLN

LINCOLN COUNTY COORDINATES:

N: 216774 14

E: 323009.90



(b) HISTORY OF ORIGINAL CORNER:

ORIGINAL SURVEYOR: EDWARD D. PALMER

DATE OF SURVEY: APRIL 1865

ORIGINAL BEARING TREES: 3" CEDAR - N20°W, 17 LKS

12" BIRCH - N70°E, 6 LKS 10" CEDAR - S67°E, 28 LKS 6" FIR - S73°W, 10 LKS

(f)(g)(h) DESCRIPTION OF MONUMENT FOUND AT THIS CORNER AND IF IT WAS ACCEPTED STATE ALL EVIDENCE (MATERIAL, TESTIMONIAL, OCCUPATIONAL, PLATS, RECORDS, OTHER MONUMENTS) USED AS A BASIS FOR ESTABLISHING LOCATION. IF REESTABLISHING THROUGH LOST CORNER PROPORTIONATE METHODS, INDICATE ALL MONUMENTS, DISTANCES, AND DIRECTIONS USED TO ESTABLISH. INDICATE TYPE OF MONUMENT AND SIGN POST FOUND OR SET.

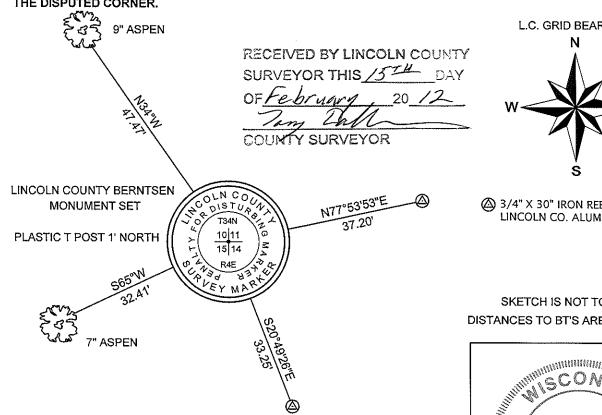
1865: EDWARD D. PALMER SET THE ORIGINAL SECTION CORNER POST.

02/03/1975: GENISOT AND ASSOCIATES, INC SHOWS AN IRON MARKER AT THIS CORNER LOCATION AND SET THE EAST AND SOUTH 1/4 CORNERS OF SECTION 10 BY SINGLE PROPORTION USING THIS CORNER (L.C. MAP B 3914-10).

01/26/2012: I FOUND NO EVIDENCE OF THE IRON MARKER SHOWN ON THE GENISOT SURVEY. TO REESTABLISH THE POSITION OF THE CORNER AS SHOWN ON THE GENISOT SURVEY I DOUBLED OVER THE EAST LINE OF THE NE 1/4 OF SEC. 10 AND THE SOUTH LINE OF THE SW 1/4 OF SECTION 10. THIS RESULTED IN TWO POSITIONS 4.19' APART. I AVERAGED THE TWO POSITIONS AND SET A LINCOLN COUNTY BERNTSEN MONUMENT FOR THE CORNER. I MADE TWO BEARING TREES AND SET TWO 3/4" DIA. IRON REBAR WITH ALUMINUM CAPS TO WITNESS

THE CORNER.

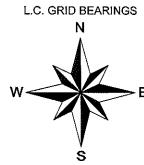
(c)(d)(e) PLAN VIEW OF CORNER WITH TIES TO AT LEAST FOUR WITNESSES. IF IN DISAGREEMENT WITH PREVIOUSLY ESTABLISHED CORNER, SHOW THE DISTANCES BETWEEN THE TWO CORNERS AND ALSO INDICATE THE TIE TO THE DISPUTED CORNER.



CERTIFICATION

I GREGORY S. MAINES, REGISTERED LAND SURVEYOR NO. 2729, HEREBY CERTIFY THAT THE CORNER LOCATION ON THIS RECORD WAS REFERENCED BY ME OR UNDER MY DIRECTION AND CONTROL AND THAT THIS U.S. PUBLIC LAND SURVEY MONUMENT RECORD IS COMPLETE TO THE BEST OF MY KNOWLEDGE AND BELIEF.

SIGNATURE



3/4" X 30" IRON REBAR WITH LINCOLN CO. ALUM. CAP SET

SKETCH IS NOT TO SCALE DISTANCES TO BT'S ARE TO NAIL IN SIDE



NDEX NO

SOUTHEAST CORNER - SECTION 10, T 34 N, R 4 E



MONUMENT SET



FACING NORTH



SOUTHEAST CORNER - SECTION 10, T 34 N, R 4 E



FACING SOUTH



FACING WEST

