

# U.S. PUBLIC LAND SURVEY MONUMENT RECORD

NOTE: THIS FORM IS INTENDED AND DESIGNED TO FULFILL ALL REQUIREMENTS OF WISCONSIN ADMINISTRATIVE CODE CHAPTER A-E 7.08 U.S. PUBLIC LAND SURVEY MONUMENT RECORD (3) (a)(b)(c)(d)(e)(f)(g)(h)(j). AN ADDITIONAL SHEET MAY BE ADDED IF NECESSARY TO CONFIRM WITH SAID REQUIREMENTS.

### (a) CORNER LOCATION:

S1/4 CORNER OF SECTION 33 TOWNSHIP 33 NORTH RANGE 5 EAST TOWN OF HARDING COUNTY OF LINCOLN

# 33

## (b) HISTORY OF ORIGINAL CORNER:

ORIGINAL SURVEYOR: J.M. MARSH DATE OF SURVEY: JULY - AUGUST, 1851 ORIGINAL BEARING TREES: 12" HEMLOCK - S49°E, 41 LKS BIRCH - S51°W, 34 LKS 11" TAMARACK - N80°W, 17 LKS 10" MAPLE - N40E, 40 LKS

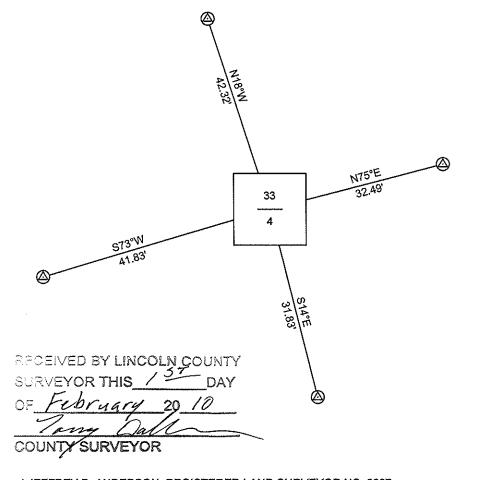
(f)(g)(h) DESCRIPTION OF MONUMENT FOUND AT THIS CORNER AND IF IT WAS ACCEPTED STATE ALL EVIDENCE (MATERIAL, TESTIMONIAL, OCCUPATIONAL, PLATS, RECORDS, OTHER MONUMENTS) USED AS A BASIS FOR ESTABLISHING LOCATION. IF REESTABLISHING THROUGH LOST CORNER PROPORTIONATE METHODS, INDICATE ALL MONUMENTS, DISTANCES, AND DIRECTIONS USED TO ESTABLISH. INDICATE TYPE OF MONUMENT AND SIGN POST FOUND OR SET.

1851: J. M. MARSH SET THE ORIGINAL 1/4 SECTION CORNER POST.

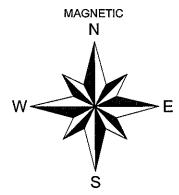
1930'S: FRANCIS FOX SET A STONE MONUMENT IN PLACE OF AN IRON PIPE AT THE TOE OF A SLOPE AND MOUNDED WITH STONE. HE NOTES NOTHING TO WITNESS.

01/05/2010: I FOUND A 6" SQUARE GRANITE MONUMENT IN GOOD CONDITION WITH A 1-1/4" DIA. IRON PIPE LAYING NEXT TO IT. THE CORNER LOCATION IS IN A CLEARCUT WITH NO SUITABLE TREES NEAR. I SET FOUR 3/4" DIA. CAPPED REBAR REFERENCE MONUMENTS AS SHOWN BELOW.


(c)(d)(e) PLAN VIEW OF CORNER WITH TIES TO AT LEAST FOUR WITNESSES. IF IN DISAGREEMENT WITH PREVIOUSLY ESTABLISHED CORNER, SHOW THE DISTANCES BETWEEN THE TWO CORNERS AND ALSO INDICATE THE TIE TO THE DISPUTED CORNER.



△ 3/4" DIA. CAPPED REBAR SET



NOT TO SCALE
DISTANCES TO BT'S ARE TO NAIL IN SIDE



I JEFFREY D. ANDERSON, REGISTERED LAND SURVEYOR NO. 2697, HEREBY CERTIFY THAT THE CORNER LOCATION ON THIS RECORD WAS REFERENCED BY ME OR UNDER MY DIRECTION AND CONTROL AND THAT THIS U.S. PUBLIC LAND SURVEY MONUMENT RECORD IS COMPLETE TO THE BEST OF MY KNOWLEDGE AND BELIEF.

SIGNATURE

SOUTH ¼ CORNER, SECTION 33 – 6" GRANITE STONE FOUND



FACING NORTH



# FACING SOUTH



FACING EAST



# FACING WEST

