U.S. PUBLIC LAND SURVEY MONUMENT RECORD


Note: This form is intended and designed to fulfill all requirements of Wisconsin Admini Public Land Survey Monument Record (3) (a) (b) (c) (d) (e) (f) (g) (h) (i). An addition conform with said requirements. (a) Corner location: Township 33 North	strative Code, Chapter A-E 5.02, U.S. nal sheet may be added if necessary to
(a) Corner location: Township 33 North	
Range 8 East	
Town/ RUSSELL	
CountyLINCOLN	
(b) (f) (a) (b) Description of manual (Section

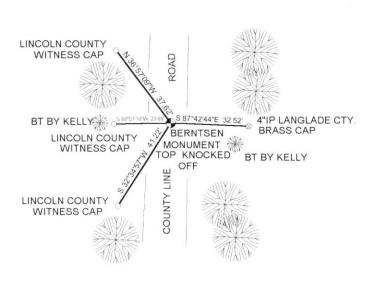
(b) (f) (g) (h) Description of monument found at this corner and if it was accepted, state all evidence (material, testimonial, occupational, plats, records, other monuments) used as a basis for accepting. If not accepted or if nothing was found, state evidence used as basis for establishing location. If reestablished through lost corner proportionate methods, indicate all monuments, distances and directions used to establish.

NOVEMBER 1975 BILL KELLY FOUND A 4" IP BRASS CAP WITNESS CORNER. AT THAT TIME RESIDENT WITNESS STATED THE ORIGINAL STONE CORNER WAS LOST DUE TO ROAD WORK. KELLY RESET THE CORNER WITH A BERNTSEN MONUMENT 6" BELOW THE SURFACE AND ESTABLISHED 3 BT's.

I FOUND A BERNTSEN MONUMENT ON THE SURFACE WITH THE TOP KNOCKED OFF ABOUNT 1' EAST OF THE CENTER OF THE ROAD.IN ADDITION, FOUND A 4" IP BRASS CAP WITNESS CORNER TO THE EAST AND 2 BT'S BY KELLY.

(c) (d) (e) Plan view of corner with ties to at least 4 witness monuments. If in disagreement with previously established corner, show the distances between the two corners and also indicate the ties to the disputed corner.






(i) I,______DAVID L. LEMKE

(type or print name) certify that the corner location on this record was determined by me or under my direction and control and that this U.S. Public Land Survey Monument Record is correct and complete to the pest of my knowledge and belief.

all (6.6.76

Signature

Date




State of Wisconsin County of LINCOLN I WILLIAM F. KELLY , do hereby certify that on the 25 day of NOVEMBER, 1975, I found evidence of the SECTION corner of SECTIONS 1,6,12 &7 Township. 33 North, Range 8Ε έ 9Ε , Fourth, Principal Meridian, as described hereon; and that from this evidence I established a new monument and accessories as described hereon to perpetuate the original location of this corner. Resident witnesses: A. SCHAUFELBERGER

T33	N-A	28E	_	
1		1	1	
1		1	1	
1		1	1	
 		i	 † -	
1		1	1	
1		I	1	
 	- 1	¦	 + -	
1-		1	1	
1		1	1	
 - +	. – –	!-	 <u>-</u> -	
i -		1	i	
1			1	
,			1	

O = Corner monument restored.

CERTIFIED LAND CORNER RESTORATION

History of original corner establishment:



Description of corner evidence found:

LOCATED WITNESS CORNER TO SECT. COR 16 T 33N - R8E & R9E.

RESIDENT WITNESS IDENTIFIED WITNESS CORNER AND SAID ORIGINAL STONE CORNER WAS REMOVED DURING ROAD WORK.

Description of monument and accessories I established to perpetuate the original location of this corne	er.
N NBT. 6" MAPLE N 88°30'W SET NEW MON 6" UNDER R8E 1 6 R9E NBT 10" MAPLE H AT BASE NBT 10" MAPLE H - 19 - 38 COLN COUNTY LINE ROAD NCOLN COUNTY LINE ROAD R8E 1 6 R9E 12 7 R8E 1 6 R9E NCOLN COUNTY NAME OF THE ROAD R8E 1 6 R9E 12 7 R9E H - 19 - 38 COLN TO WAPLE H - 19 - 38 COLN TO WAPLE H - 19 - 38	SET MONUMENT IN ROAD FROM WITNESS CORNER AND MARKED NEW BEARING TREES.
Dated at ELCHO, Wis., this 25th day of Novemb	BER , 19.75
Signature Welleum J. Rolly Title Registered Land Surveyor Registration (County Surveyor, Registrated Land Surveyor, or other duly authorized official)	No. 5 1098
Office of Register of Deeds, County of, I hereby certify to instrument was filed in this office for record on theday ofato'clock M.	that the within
(Register of Deeds)	

State of Wisconsin County of LANGLADE I WILLIAM F. KELLY , do hereby certify that on the 25 m day of November , 19 75 , I found evidence of the 5ECTION corner of SECTIONS 1, 6, 12, 5 7 Township 33 , North, Range 8 E 5 9 E , Fourth Principal Meridian, as described hereon; and that from this evidence I established a new monument and accessories as described hereon to perpetuate the original location of this corner.					
Resident witnesses:					
A. SCHAUFELBERGER					
T. 33NR.9E.					
O = Corner monument restored.					

CERTIFIED LAND CORNER RESTORATION Index No. History of original corner establishment: KELLY 51098 ELCHO, SE Sec 1-33-8 William In Kelly Description of corner evidence found: LOCATED WITNESS CORNER IDENTIFIED BY RESIDENT WITNESS. DRIGINAL STONE CORNER REMOVED DURING ROAD WORK ACCORDING TO RESIDENT WITNESS. EXC. ROAD AND SET NEW MONUMENT AT CORNER LOCATION FROM WITNESS CORNER Description of monument and accessors I established to perpetuate the original location of this corner. NOT 6" MAPLE & COUNTY LINE ROAD WITHESS CORNER + AT BASE FOUND IN PLACE 4" PIPE WITH BRASS CAP NBT 10" MAPLE. (+ AT BASE MARKED: 25 NOV 75 33.0' EAST WFK SET NEW MONUMENT ON CORNER NBT 10" MAPLE + AT BASE MARKED NEW BEARING TREES. ELCHO, Wis., this 25th day of NOVEMBER, 1975 Signature Welleau J. Kelly Title RE61STERED LAND SURVEYOR Registration No. 5 1098 (County Surveyor, Registered Land Surveyor, or other duly authorized official) Office of Register of Deeds, County of...... instrument was filed in this office for record on the ...day of. at o'clock M. (Register of Deeds)